

TRI-STATE ADVENTURE RIDE

Manitou Beach Michigan ersion January 2012 102.35 Miles 55% Gravel

45% Paved Road Warning!

warning:
Use of this guide is at your own risk.
There are hazards and other items not listed and they will be encountered by you. This course contains public roads, highways and trails. Conditions of these are beyond the control of those that developed this guide. You are responsible for your actions and your compliance

You are responsible for your actions and your compliance with any applicable laws.

By using this guide you agre to not hold the developers liable for any type of misfortune you experience. If you do not agree, dispose

of this guide immediately.

LEGEND

LEGEND
PR.....Paved Road
GV....Gravel Road
DT.....Dirt Road
NOTE

On Any Intersection Pictograph, Always Enter From The Bottom Vertical Line.

00.00 START 1
Turn Left
Onto
Devil's Lake Hwy
From Paved Exit
Of Public Access
58.5 Miles To First Gas

0.96 PR Stop At Manitou Rd









Reset 5 AT STONE MARKER 52.1 Miles - 50.25 Miles to Go PR 0.75 42 Stop At Territorial 1.25 PR 43 Mead PR 3.30 Austin GV 4.30

5.30 PR 46 Stop At Camden

Bishop



6.40 GAS & FOOD
On Left

More Food Across


Camden Cafe (yum)


Reset 6
Corner of Wales (Gas) & Main


The Street On Right


Turn Left (North) Onto Main 58.5 Miles - 43.85 Miles To Go 0.30 PR 49 Alvord

2.30 GV So Yield At Grant











Left Is Site Of wdey Motocross And 4 Hour **Enduro Races** In The 1970's 95

GV 7.70 Stop At US-127 Hoxie Changes To Raymond Across US-127

G۷ 96 8.90 Stop At Sorby

> PR 97

Stop At

Manitou PR 10.40 Stop At Rollin

9.40

PR 11.15 's Lake Hwy

PR 100 12.11 End At Public Acce



TRI-STATE ADVENTURE RIDE

Manitou Beach Michigan Version January 2012 102.35 Miles 55% Gravel 45% Paved Road