

SCENIC

89.84 Miles 64% Gravel 36% Paved Warning!

your own risk

roads, highways and trails. Conditions of these are

by using this guide you agree liable for any type of misfortune you experience.

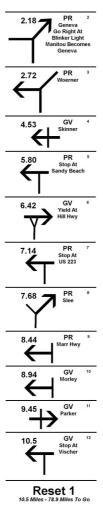
If you do not earee, dispose

GV Dirt Road

Bottom Vertical Line Start At Paved Exit Of Public Access

27 1 Miles Start To Eigst Gas

70.19 Miles Start To 2nd Gas 0.96 Stop At Manitou





20.7 Miles - 69.14 Miles To Go







PR ²⁸ comes GV









Reset 3 es - 62.74 Miles To Go 27.1 Mil 43.09 Miles To Next Gas Reset At 00.00 Flagpole Turn Right Onto US 12 33 GV 0.90 Ayers G۷ 34 2.54 Stop At Wellwood











PR 41 10.30 Stop At Austin


Reset 4


37.4 Miles - 52.44 Miles To Go

0.90


PR 42


Stop At Mill











85 G۷

Stop At

2.27

ADVENTURE RIDE Manitou Beach Michigan Version January, 2012

89.84 Miles

IRISH HILLS SCENIC

64% Gravel

36% Paved